

# **FOR SALE**

### **ALLIGATOR BAYOU HUNTING CLUB**

DUCK HUNTING, DEER HUNTING, PRECISION LEVELED FARMLAND
758 +-/ ACRES
HUGHES, ARKANSAS

G A ROBINSON LAND CO. LLC IS THE EXCLUSIVE AGENT FOR THE PROPERTY DESCRIBED HEREIN. THIS BROCHURE AND ALL INFORMATION CONTAINED HEREIN IS BELIEVED TO BE CORRECT; HOWEVER, WE MAKE NO GUARANTEE AS TO ITS ACCURACY.

PROSPECTIVE BUYERS ARE URGED TO INSPECT THE PROPERTY AND PERFORM THEIR OWN INDEPENDENT DUE DILIGENCE. AGENTS

ASSUME NO LIABILITY AS TO ERRORS, OMISSIONS OR INVESTMENT RESULTS.

**BERT ROBINSON IV** | bertrobinson@garobinson.com **901.652.9725** | www.garobinson.com 91 South Front Street · Suite 02 · Memphis, TN 38103



#### TABLE OF CONTENTS

- PROPERTY SNAPSHOT & FARMLAND DETAILS
- PROPERTY PHOTOS
- LOCATION DETAILS
  - LOCATION MAP
  - AFRIAI MAP
  - FIELD MAP
  - USDA Maps

FOR APPOINTMENT PLEASE CONTACT
BERT ROBINSON IV





**Hughes**, **Arkansas** 

THE PROPERTY:	Alligator Bayou Hunting Club offers proven duck hunting, trophy deer hunting, dove hunting and significant farm income.
LOCATION:	The property is located 40 minutes from Memphis in Lee County Arkansas in the Mississippi flyway.
INTERACTIVE MAP:	https://id.land/ranching/maps/178bc3e155b100707057872d273f065f/share
ACREAGE:	758 total acres, 220 acres cropland, 440 acres WRP. Approximately 350 acres can be flooded for duck hunting.
PROPERTY FEATURES:	<ul> <li>Years of proven duck hunting in cypress filled Alligator Bayou, rice fields and WRP moist soil units</li> <li>3 precision leveled irrigated rice fields providing good cash flow as well as proven duck hunting</li> <li>Crop share on farmland</li> <li>One mile of Cypress-filled Alligator Bayou</li> <li>Located one mile from Mud Lake Club and near The Mississippi and St Francis Rivers</li> <li>5 pits and 4 blinds</li> <li>Numerous deer stands</li> <li>Sunflower fields planted annually for doves</li> </ul>
ASKING PRICE:	\$3,900,000
Showings:	Available by appointment only

#### **FARMLAND**

ACRES:	220 total cultivated acres, 120 acres are precision leveled
IRRIGATION:	1 well irrigates the precision leveled acres & provides for duck flooding
Soils:	Predominately Sharkey Clay with some Earle Silty Clay
ESTIMATED FARM INCOME:	\$20,000 - \$30,000 annually

**BERT ROBINSON IV** | bertrobinson@garobinson.com **901.652.9725** | www.garobinson.com 91 South Front Street · Suite 02 · Memphis, TN 38103



#### **PROPERTY PHOTOS**











#### PROPERTY PHOTOS











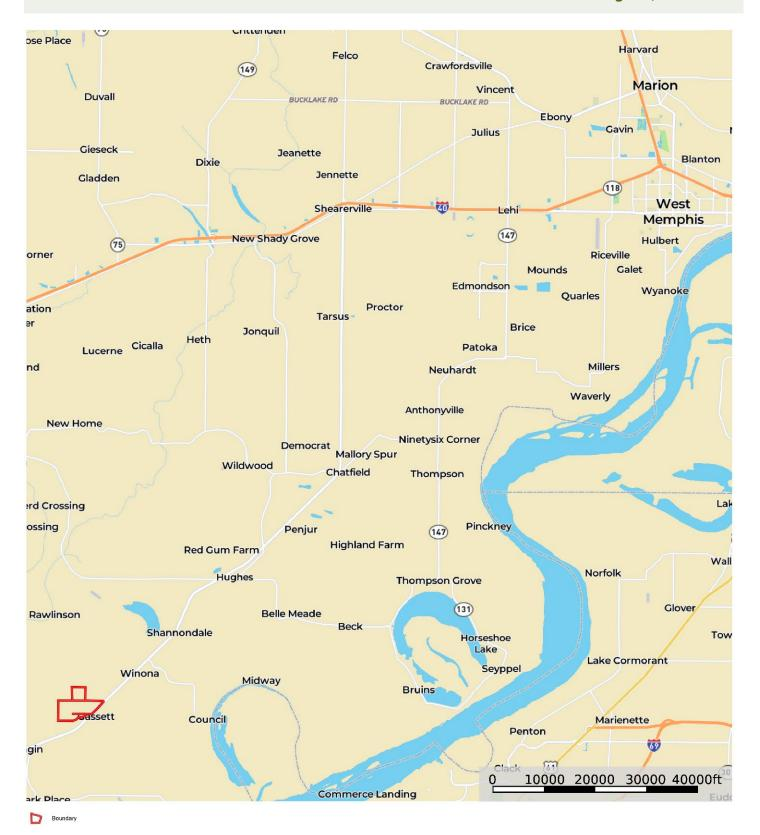
## PROPERTY SNAPSHOT & FARMLAND DETAILS







#### **Hughes**, Arkansas



#### **Hughes, Arkansas**

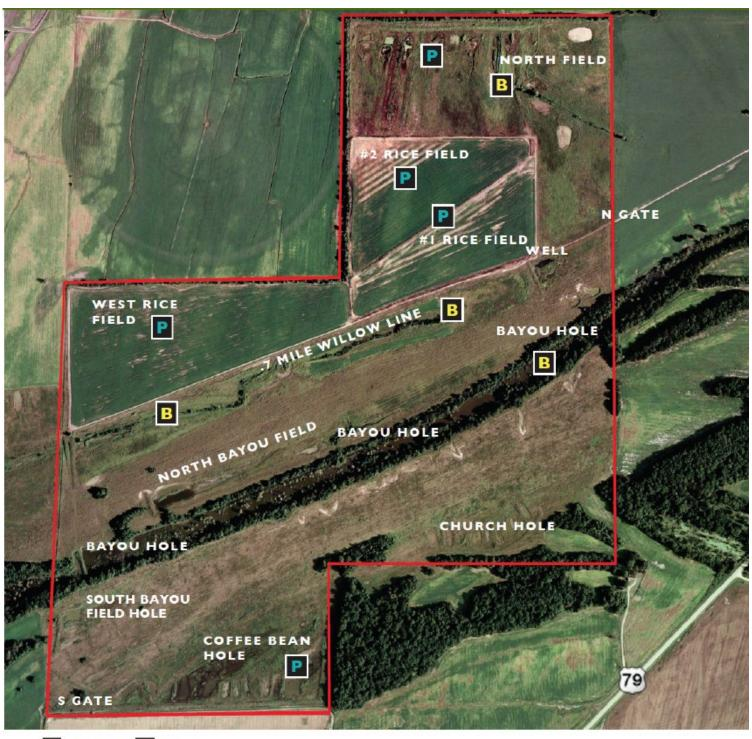








**Hughes, Arkansas** 



B BLIND P PIT

FIELD MAP

**Hughes**, Arkansas



Non-Cropband; Cropband Tract Boundary

Aetiand Determination identifiers Restricted Use

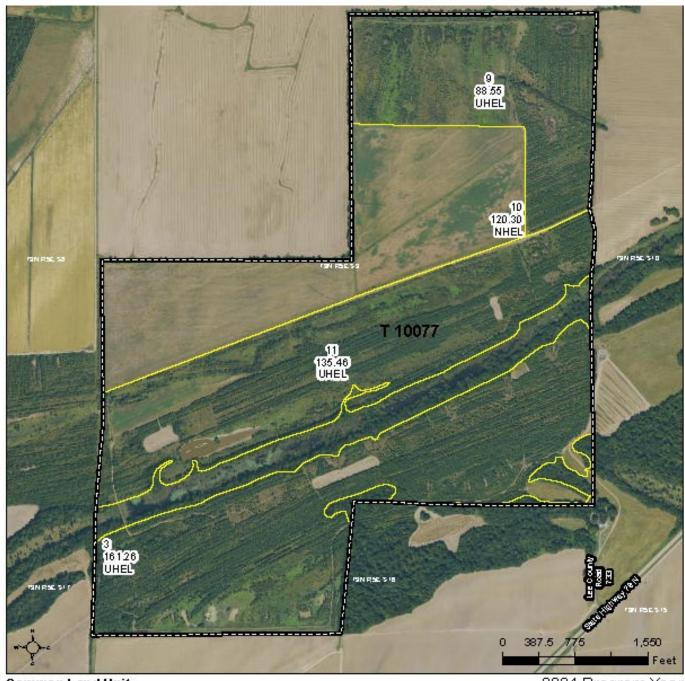
Imagery Year: 2023

2024 Program Year Map Created April 18, 2024

Farm 4155 Tract 11218

**USDA MAP** 

**Hughes**, Arkansas



Common Land Unit
Not-Croptand; Croptand
Tract Borndary

Aetiand Determination identifiers

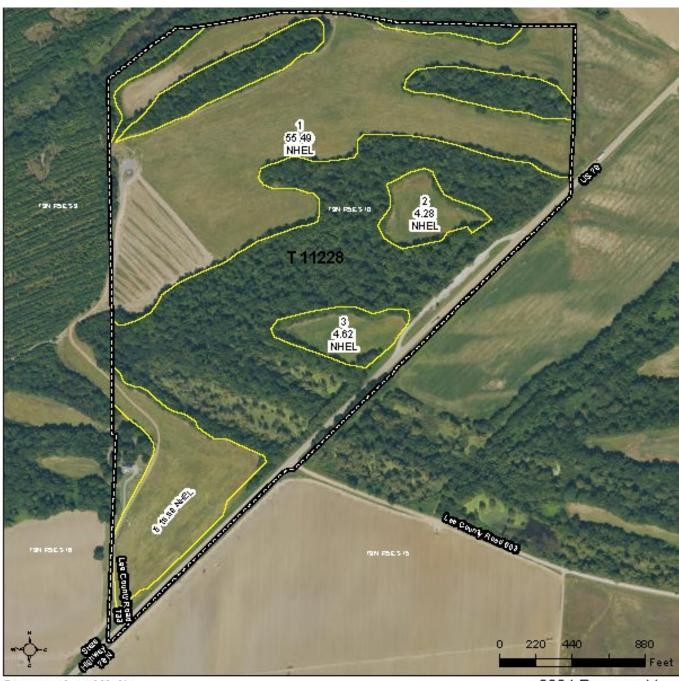
Restricted Use

Imagery Year: 2023

2024 Program Year Map Created April 18, 2024

> Farm **3314** Tract **10077**

**Hughes**, Arkansas



Common Land Unit
Not-Croptand; Croptand
Tract Boundary

Aètiand Determination identifiers

Restricted Use

Imagery Year: 2023

2024 Program Year Map Created April 18, 2024

Farm **4172** Tract **11228** 

**USDA MAP**